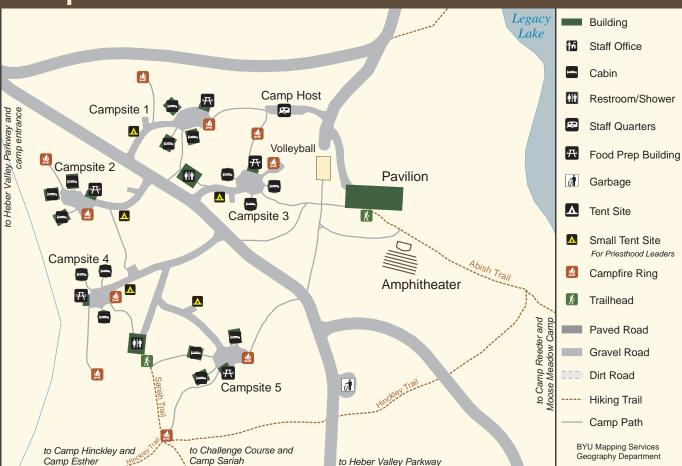
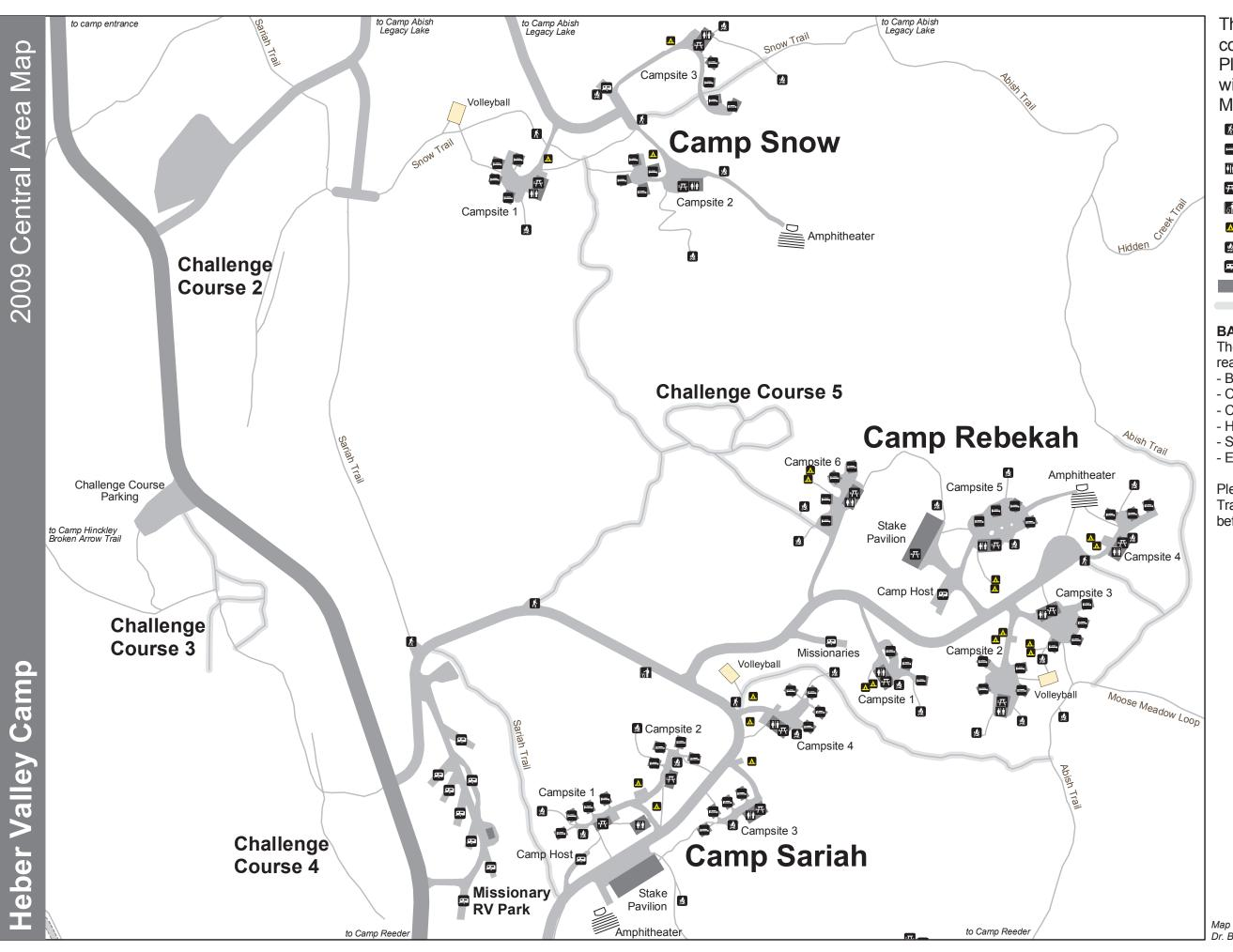


Camp Abish





This map does not completely cover the Heber Valley Camp. Please use this Map together with your Heber Valley Camp Map.

- Trailhead
- Cabin
- □ Restroom/Shower
- Food Prep Building
- Garbage Dumpster
- Priesthood Tent SiteCampfire Ring
- Missionary Residence
- Buildings
 - New trails in 2009

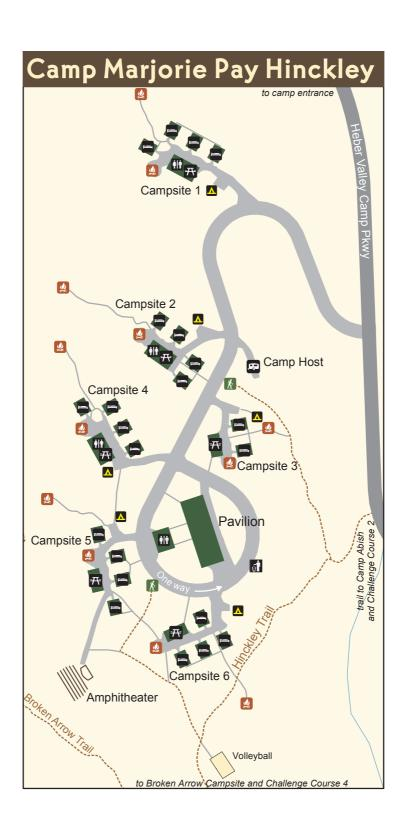
BACKCOUNTRY HIKERS:

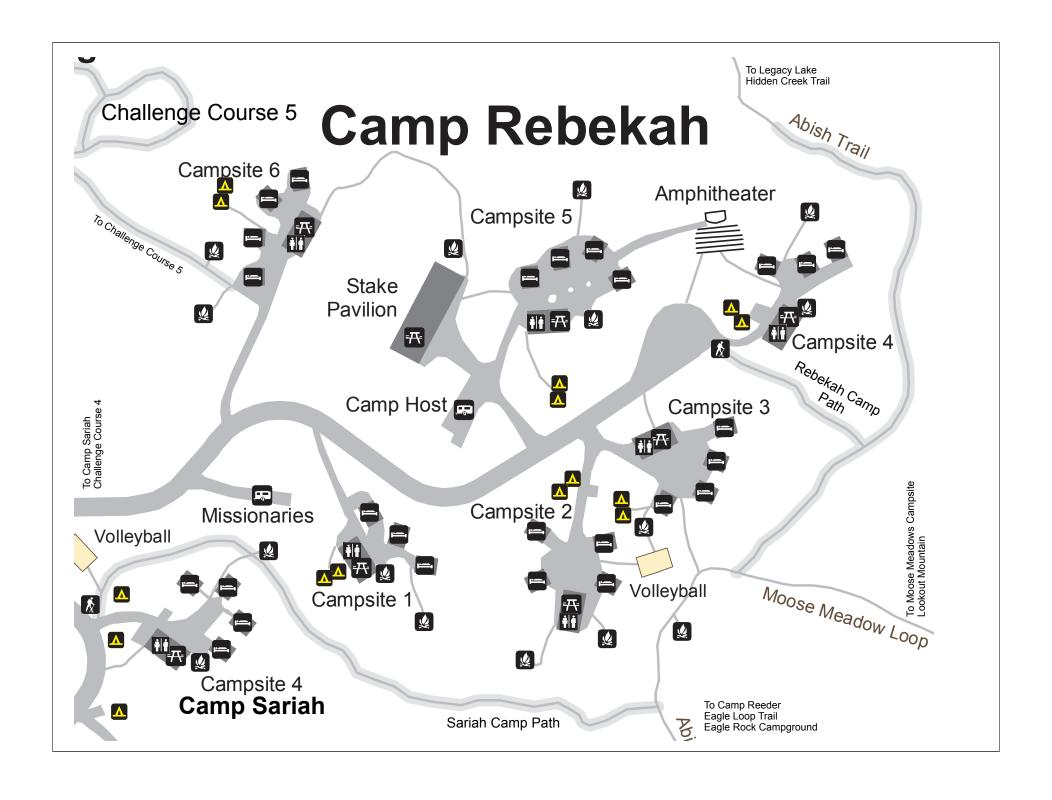
The following trails are being realigned, rebuilt, or eliminated:

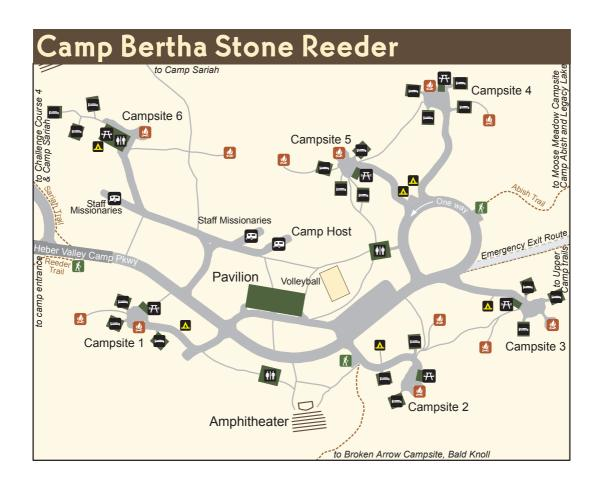
- Bald Knoll Ridge Trail
- Crows Nest Trail
- Crows Nest Loop
- Hidden Creek Trail
- Shepherd Trail
- Eagle Loop Trail

Please contact your Camp Host or Trail Host for detailed information before hiking in the Upper Camp area.

Map prepared July 2009 Dr. Brandon Plewe, BYU Geography







Camp Sariah to Heber Valley Parkway and Building Camp Entrance ģή Staff Office Campsite 4 Cabin ŧlŧ Restroom/Shower Campsite 2 Staff Quarters Food Prep Building Δ ν**i** Garbage Δ Tent Site Campsite 1 Small Tent Site For Priesthood Leaders to Camp Abish Ħ Campfire Ring Campsite 3 Trailhead Camp Host 📻 Volleyball Paved Road **Gravel Road** Pavilion Dirt Road Hiking Trail **Amphitheater** Camp Path **BYU Mapping Services**

Geography Department

to Heber Valley Parkway

